

The Maquoketa River at Buzzard Ridge.



Watercraft campsite at Retz Wildlife Area.

The Maquoketa River is a popular and scenic river with relatively consistent flows and excellent fishing. In its headwaters, the Maquotea is a coldwater trout stream containing a trout fishery upstream of the lake at Backbone State Park. A number of watercraft campsites are available offering downriver paddlers opportunities for multiple days on the river. Downstream of the dam at Backbone, it transitions into a walleye-smallmouth bass fishery. The area from the Mon-Mag Dam to Pictured Rocks Park is one of the most heavily paddled sections of river in lowa. The areas in the vicinity of the Canton Canoe Access are also well known for their remarkable bluffs and wild setting. Anywhere downstream of the Mon-Maq Dam is a "big river" species fishery, including sturgeon, sauger, flathead catfish, and drum.

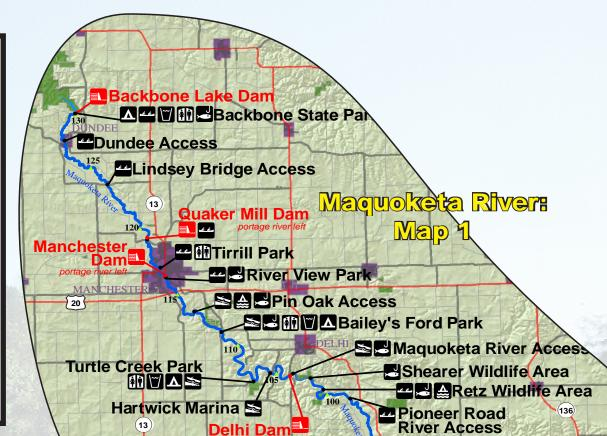
Note that there is no portage to get around the Delhi Dam, and that the section of river above it is primarily flanked by private residences along the still waters of Lake Delhi. This area requires a vehicle shuttle from Turtle Creek Park to the Maquoketa River access downstream of the dam.

Major fish species present: Smallmouth bass, channel catfish, northern pike, walleve

Minor fish species present: Crappie, white bass

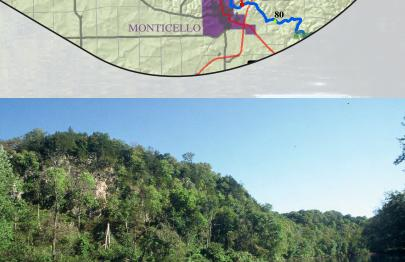
Legend

- Hard-surface boat ramp
- Carry down access
- Unmaintained access
- Fishing access
- **▲** Campground
- Watercraft campsite
- Restroom
- Drinking water near river
- Dam (danger!)
- Rapids or rock dam
- 5-mile markers, from mouth
- Federal or state highway
- Paved & unpaved roads
- City or town
- Public lands

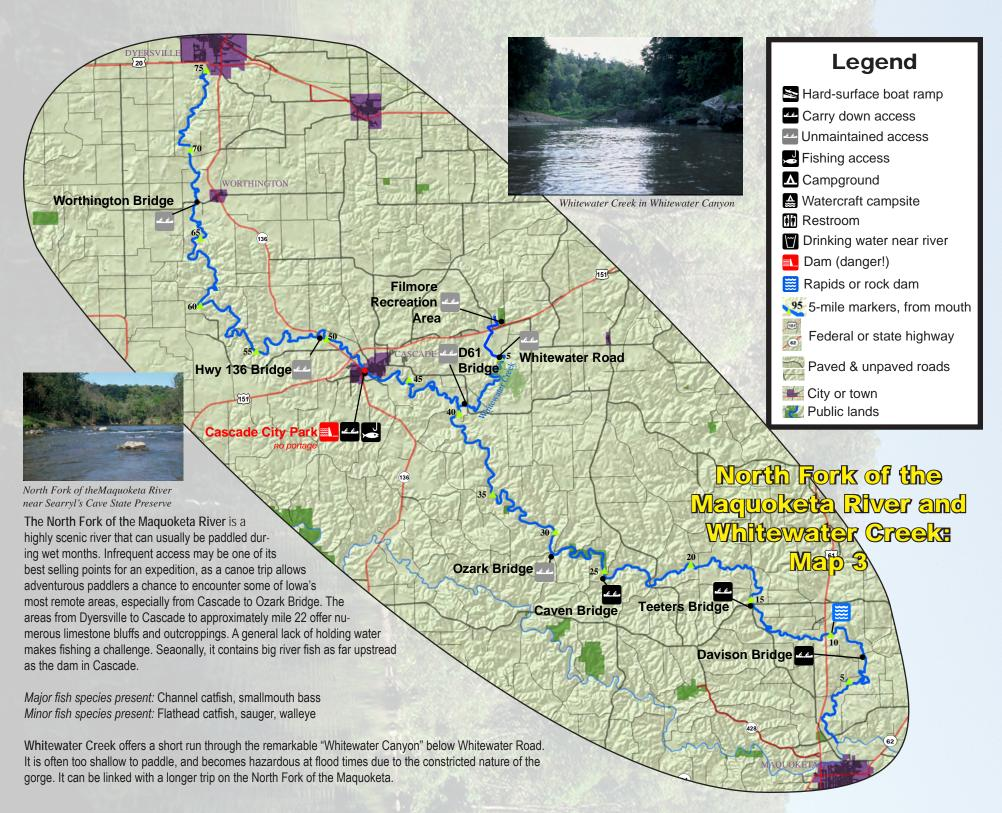


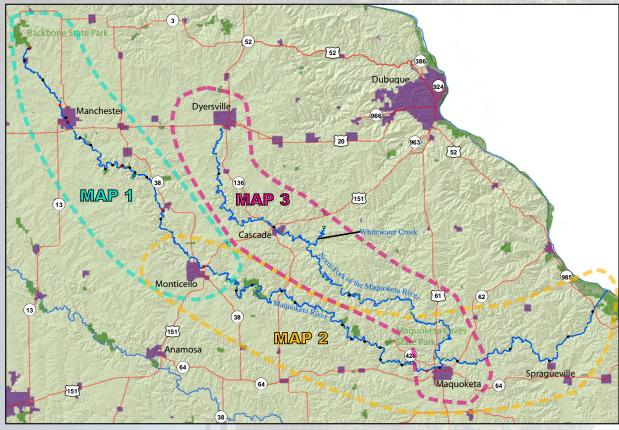
Dunlap Park





Mon-Maq Dar





Maquoketa River, North Fork of the Maquoketa River, and Whitewater Creek



Be safe out there!

Wear a life jacket!

They really do save lives. It won't work if you don't wear it.

Don't boat under the influence

For your safety, don't use alchohol or drugs on the water.

Watch for hazards

On rivers, hazards like dams, fences, snags, rocks, and bridge abuttments may be present. Dams and snags in particular can be killers. Avoid them!

Plan to get wet!

You may capsize, so dress for the weather. When the water and/or weather get cold, warm-when-wet clothing and a wetsuit are needed.

Stay legal!

Camping on sandbars is allowed only downstream of the City of Maquoketa on the rivers in this guide. Most areas along the rivers upstream of Maquoketa are privately owned – these waters are navigable, but you *must* respect private property.

Littering is a crime – pack out everything you bring in. Report littering or dumping by calling 888-NOLITTR.

Resources

Water trails and recent listing of canoe/kayakk liveries www.iowadnr.gov/watertrails/

River gages waterdata.usgs.gov or www.rivergages.com

Expedition & Fishing Guide



